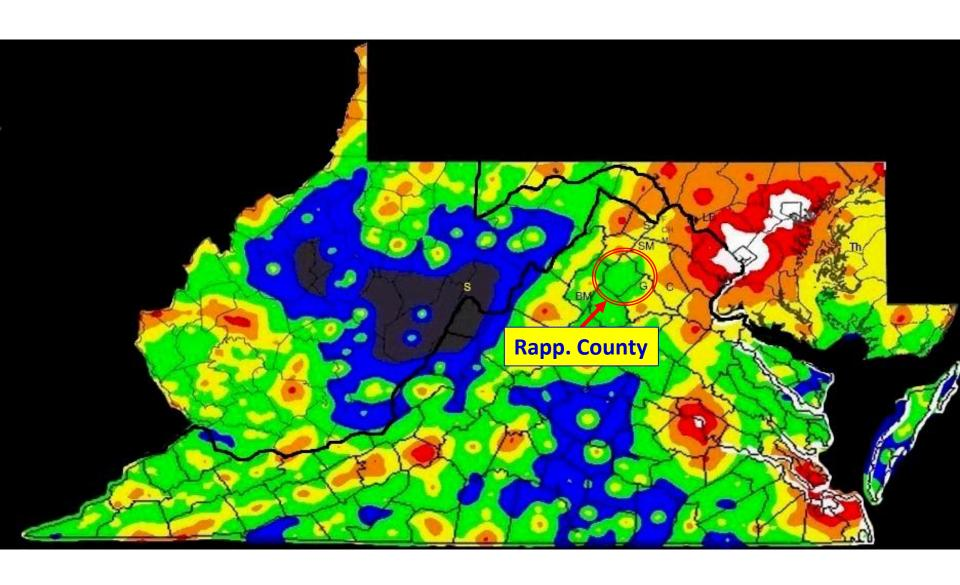
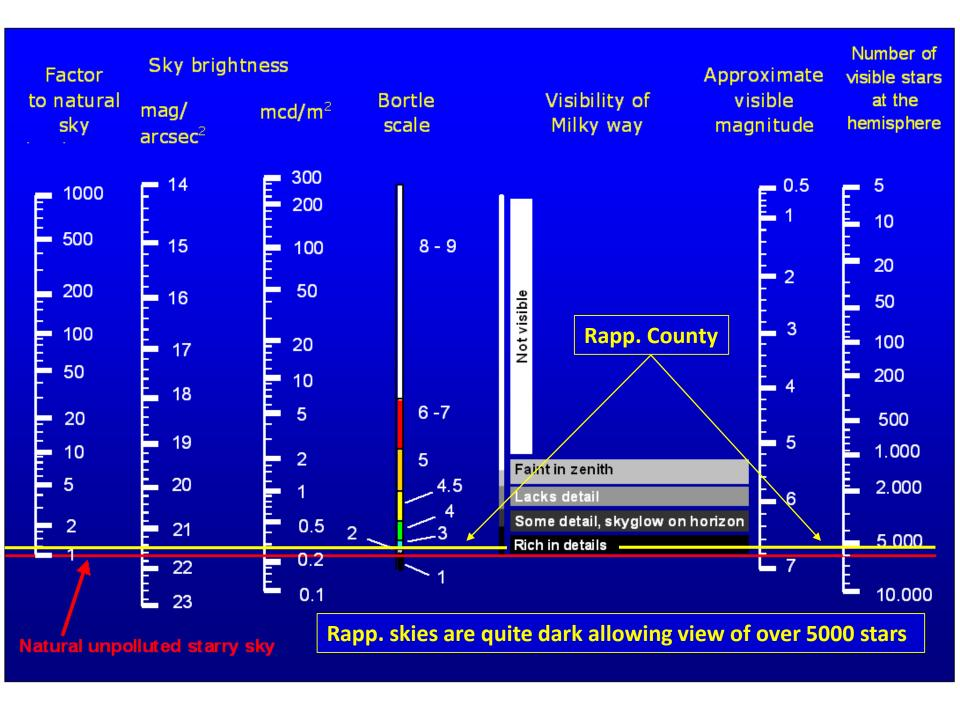
How Dark are Rappahannock Skies?

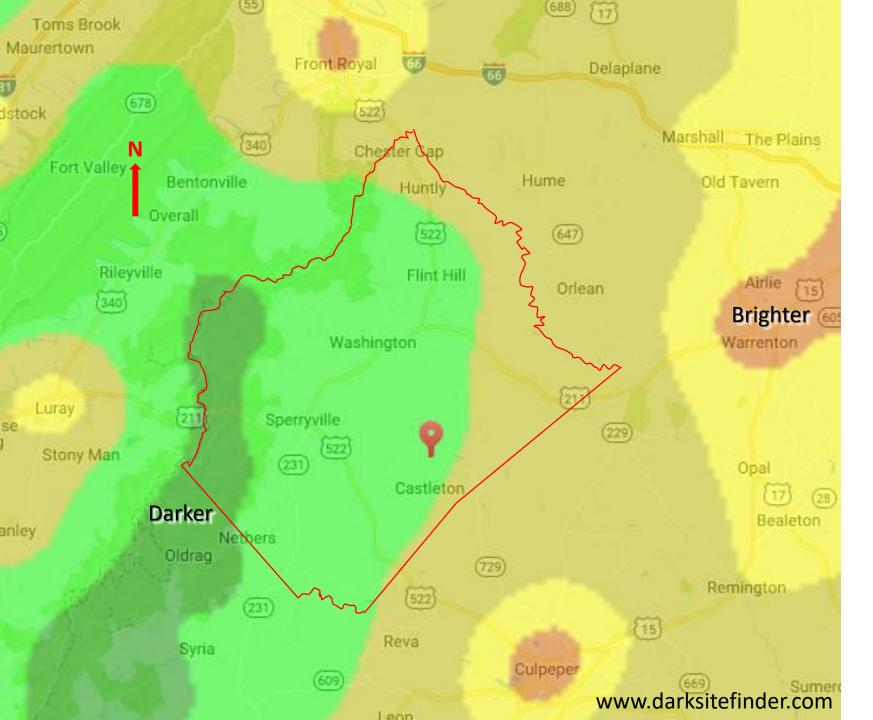
RLEP

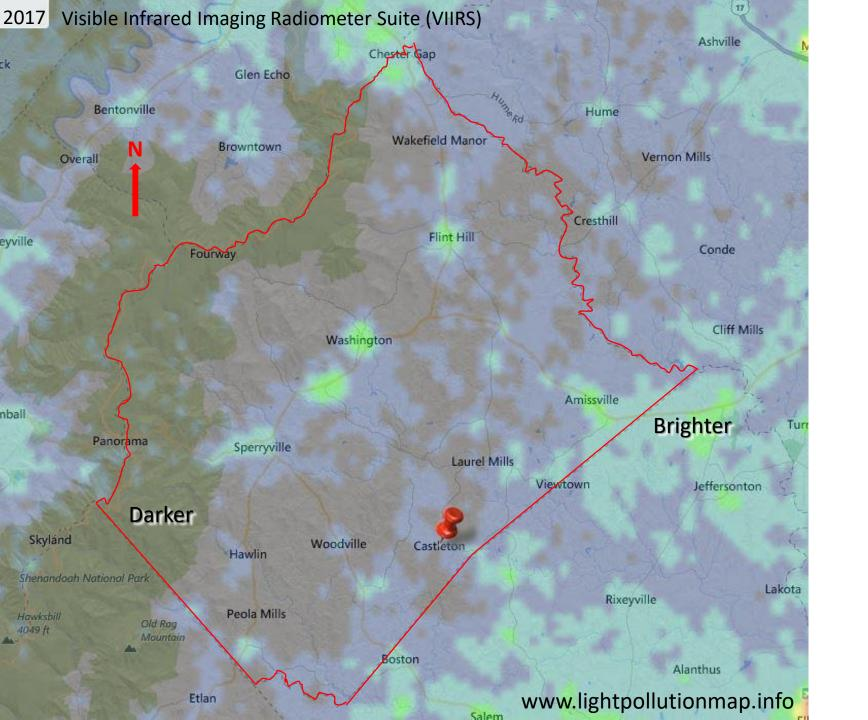
2017




Light Pollution Map with Rappahannock County Highlighted (dark, but not as dark as parts of West Virginia)










Rappahannock skies range between
Bortle Class 3 (rural) and
Bortle Class 4 (rural/suburban transition)



Milky Way as seen from Castleton, VA

Sept. 16, 2017 composite of separate sky and land photos to highlight details of both

(courtesy of Joyce Harman)

